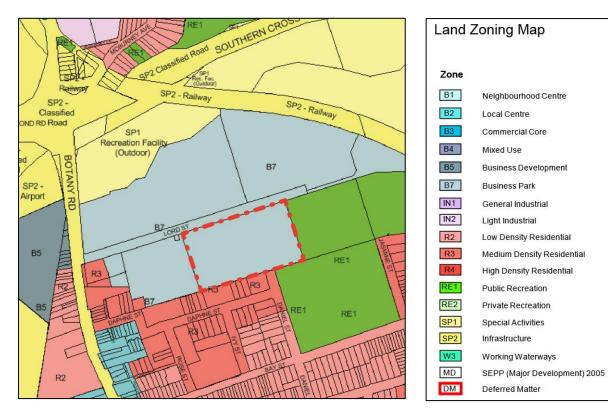
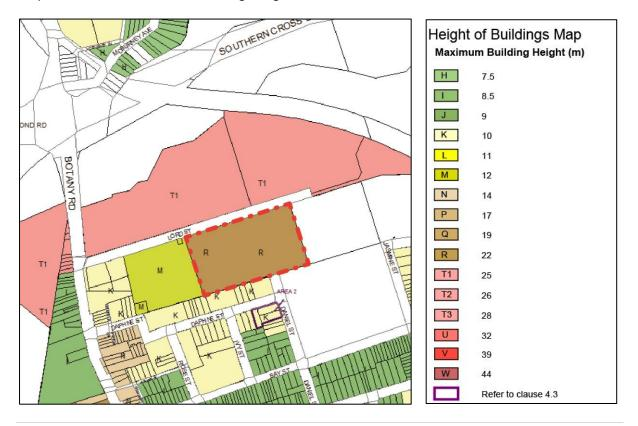
<u>Attachment 1 – Botany Bay Local Environmental Plan 2013 – Planning Controls (Existing)</u>

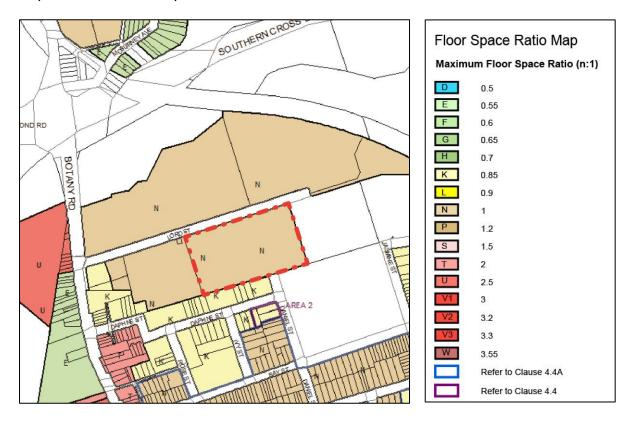
Map Extract A - Land Zoning



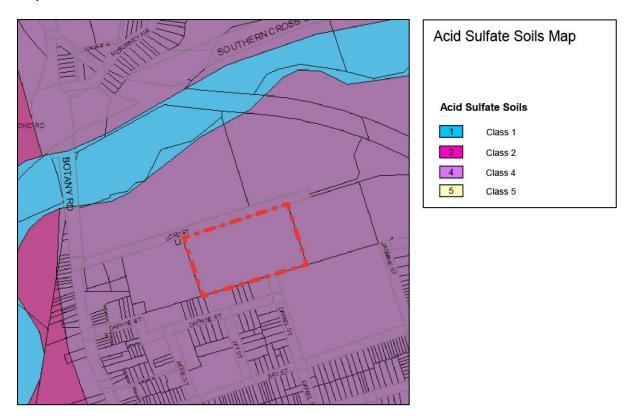
Map Extract B - Maximum Building Height



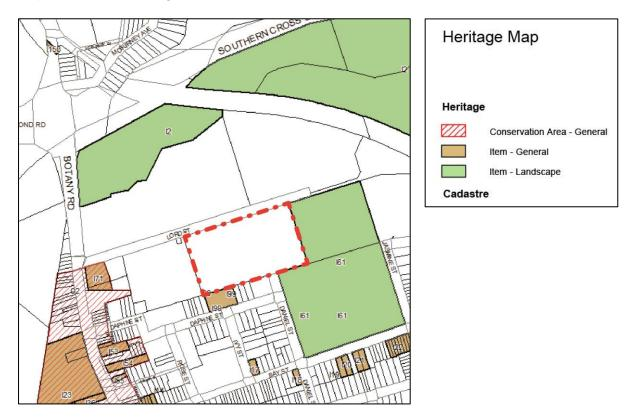
Map Extract C - Floor Space Ratio



Map Extract D - Acid Sulfate



Map Extract E - Heritage



Map Extract F – Foreshore Building Line; Terrestrial Biodiversity and Wetlands

